

Regional Framework for Lightning Early Warning System for SAARC Countries Presentation by

Climate Resilient Observing Systems Promotion Council

Venue SAARC Disaster Management Center, Gandhinagar Date : 17 October 2019

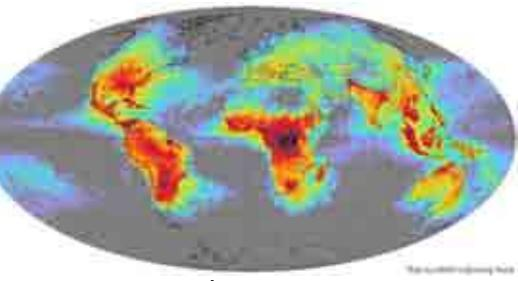
Col Sanjay Srivastava

Email <u>sanjaysonisa@gmail.com</u> Mob +917667860470



Lightning – direct promulgation of climate change extremities


- Global phenomenon, 2 million lightning anytime
- Heat Moisture- Convection
- Global warming, Heat, deforestation, depletion of water bodies, pollution, environmental degradation
- Deaths now 24000 plus
- Climate Change extremities rising ---- lightning ---- Fatalities
- Deaths MUST stop
- Scientific community centric approach





Lightning

- Lightening strikes are common along with monsoon and hailstorms, caused by cloud to cloud or cloud to land (hill) collision discharging huge uncontrolled negative energy towards earth
- At least 5000 deaths in SAARC countries per year is attributable to Lightning (Source : NOAA, U.S.A,National Crime Records Bureau, India)
- Hilly, foothills, river basin, dry land, coastal states record substantial losses
- Lightening is still taken as mystery or act of God in many countries
- Lightning Early Warning System is not developed in many countries





Effects of High Impulse Current on Human Being

•The current flow through a human body may cause respiratory problem, ventricular fibrillation, and cardiac fibrillation, muscular contraction and burn.

•In lightning injuries study, the accident can happen through direct or indirect strike such side flash and step voltage.

•Over 50% of lightning injuries in developed countries is caused by step

6 (Foult Commit)

voltage.

Respiratory

Problems

Lightning protection system should be mandatory in Government buildings, industries, schools, hosp itals public places to home.

Normal ECG



Ventriquia: Fibriliamon ECG



Disorganized electrical purses cause the lower chambers wentricked to quowe tratead of pumping blood

If untreasted, this cars result in sudden cardian inmet and death.

Anthythmic Origin +



Major Impact of Lightning strikes

Injury to living being by electric shock

CROPC

Failure of Electrical & Electronics Equipment

Physical damage

- Loss of Human and Animals Life
- Loss of Services to the Public
- Loss of Cultural Heritage
- Economic loss



Early Warning Systems

- Know the disaster –Lightning
- Detection based on its parameters
- Forecast Impact Based
- Dissemination localisation
- Response mechanism Self response
- Dos and Donts



Lightning Early Warning System

The standard delegatores hav phones in the excludior of a threaderstame and families dimension bases on the phones of the electric duck for space of dischargets thet they can resolution.

Press 1: The electric half texts. Press 2: 2100-chull and churd to churd lighting Press 3: Churd to churd and churd to ground lighting Press 3: Norther of lighting halfs decreases.



Components

- Electric Charge
- Inter cloud (IC) Flashes
- Cloud to Ground (CG)
 Flashes
- Sound Low VHF 1-30 MHz
- Energy 250 K Joules
- Current 30- 180 K Ampere



Phillipines P-POTEKA

TABLE II.

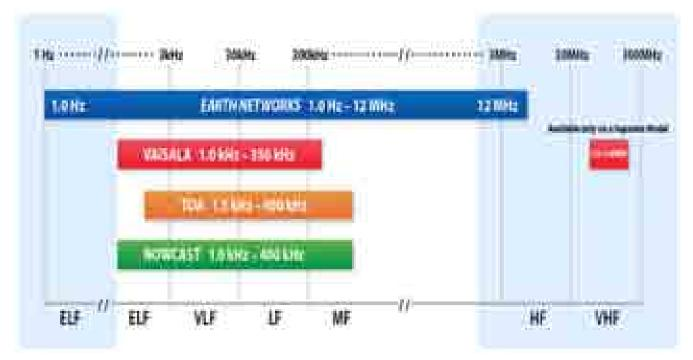
OVERVIEW OF SENSORS MOUNTED ON DENSE OBSERVATION SYSTEM (P-POTEKA)

Name of sensors	Observation components [Range of observation]	Implementers (Model number)
Slow antenna	Electrostatic field change	Unique development
Electric field mill	Electrostatic field	Unique development
Infrasound (High frequency)	Infrasound by thunder [0.1-1000Hz]	SAYA Inc. (ADX II -INF03)
Automatic weather station	Wind speed Wind direction Temperature Humidity Pressure Solar radiation intensity Rain detection	Meisei Electric Co., Ltd.
Rain guage	Rainfall amount	Meisei Electric Co., Ltd.



LDS Wide-band Range of Detection

Produces high IC lightning detection efficiency on a continental scale enabling severe weather





Lightning scenarios

- Cumulonimbus cloud , light wind
- Thunderstorm, hailstorm, squall
- Heavy rain
- Cloudburst, tornadoes, hurricane
- Cyclone
- Dry Lightning



Lightning in India

Its mostly cloud to cloud or cloud to ground lightning

Period – June to September during the monsoon, especially in initial and terminal phase of monsoon,

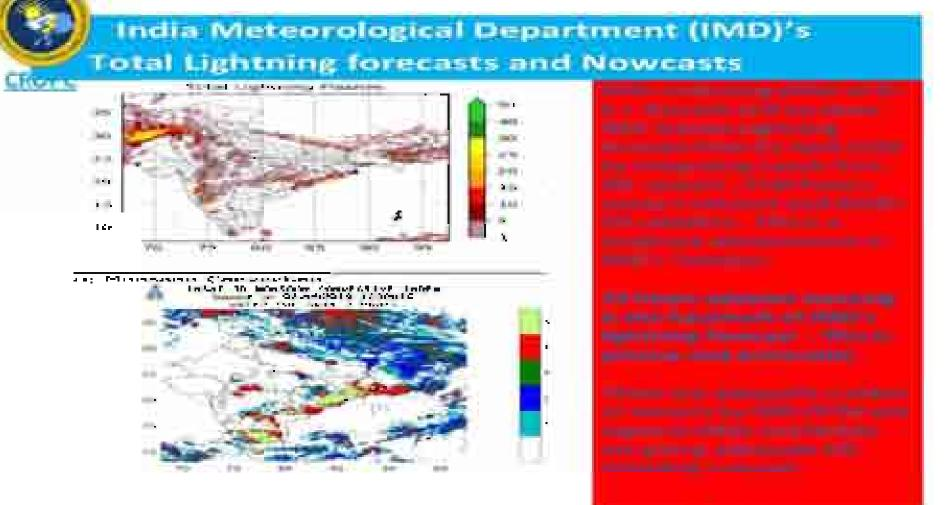
Number of lightning days are less but deadly and intense

- Approximately 2500 plus deaths per year due to lightning, per strike casualties are in large number
- Rural areas and Forests with tall trees and water bodies are most vulnerable, 95 % deaths are in rural areas and people standing under tall trees
- Urban areas are less vulnerable due to having large number of lightning conductors, less number of tress and water bodies



Reason-Climate Change extremities

- Global Warming
- Heat high temperature
- Concretisation
- Depletion of water bodies
- Deforestation
- Pollution
- Carbon emmission
- Reduction in green cover



IMD's now-cast gives you 3 hours to 30 minutes early warning against Lightning Web Link to IMD's Lightning forecast

http://srf.tropmet.res.in/srf/ts_prediction_system/index.php

State Governments and other stakeholders should take this IMD's farecast on lightning to community on time and thereby can reduce the losses to life, livestock, livelihood and assets substantially.

Phermatical Hers Carton I differences and N_{2} whereas Phase contains the ansatz -

Marken and Schitcher gleenersg. The proof.



Lightning Observing Systems and Early Warning Products

Observing Systems	Web Link
Satellites – Meteosat, RAPID and other satellites	www.mausam.gov.in
NCMRWF Regional 4 km model	Srf.tropmet.res.in/srf/ts- prediction_system/index.php
Lightning Detection Sensors (LDS)Network	http://imd.gov.in
Ensemble Model based	Srf.tropmet.res.in/srf/ts- prediction_system/index.php




Doppler Radars and other Radars Network













India Meteorological Department (IMD)'s Lightning Early Warning Products

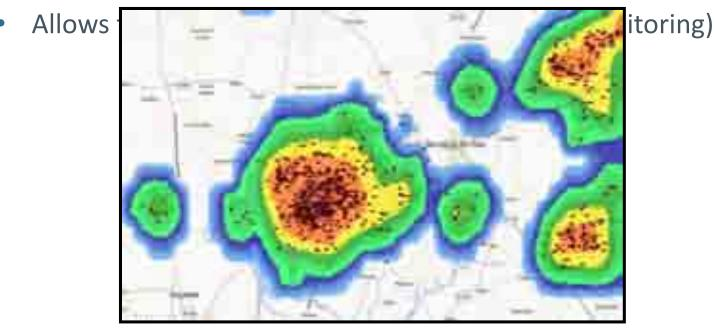
Time in advance	Model	Detection
48 hours look out lead time	High resolution Global Model Thunderstorm 12.5 km spatial resolution	Lightning flash, Lightning probability, Heavy rain, gusty wind
24 hours lead time	High resolution Global Model	Lightning flash, Lightning probability, Heavy rain, gusty wind
2-3 Hours Nowcast	Multiple models	Lightning, thunderstorm, squall, cloudburst



PulseRad

Synthetic Radar using Total Lightning <u>only</u>

- Produces radar imagery by correlating radar dBZ and lightning flash rate
- Allows to identify heavy rainfall for severe weather monitoring



Sao Jose Rio Preto – Severe Storm Cell with PulseRad 11/13/12

Dissemination System



Mobile App based Dissemination

int of an environments

and the loss And an opposite of the second

35.27

10.21

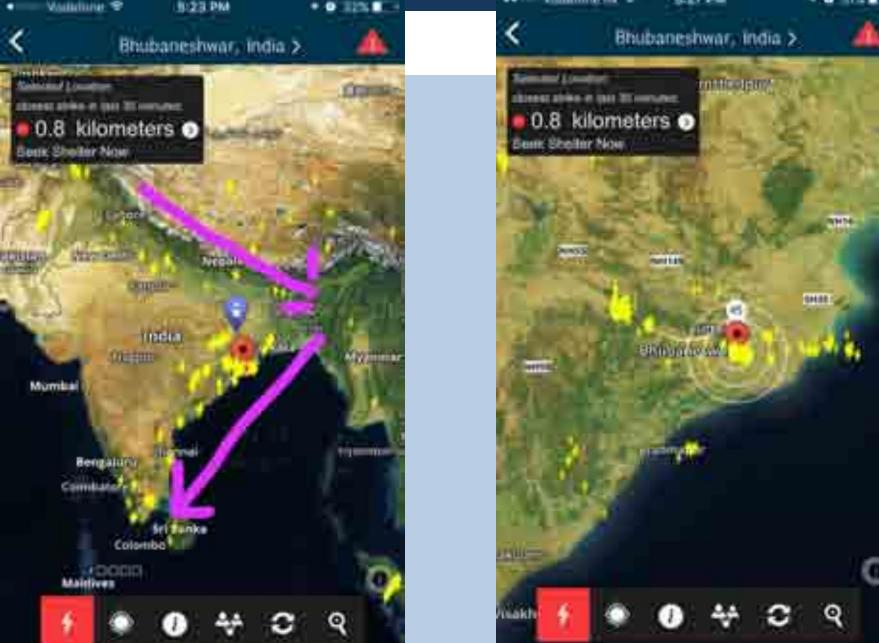
10.21

10.44

- H



Mobile App based Dissemination



Products and Services

Product/Service	Description
Lightning Sensor Data Services	OEM equipment. Most modern in the world capable of detecting both CG and IC lightning ranging from 1Hz to 12MHz
Weather Station	27 observed and calculated measurements
Digital signal Processor and Network Appliance	Lightning sensor and weather station connected to a single network appliance for ease of installation
Flexible Mounting Options	Rooftop, telecom tower
Electricity and Internet	Minimal electricity consumption with 3 hour battery back up. Usually about 20 units per month. Maximum 10 GB of data required per sensor per month
Warranty	10 years

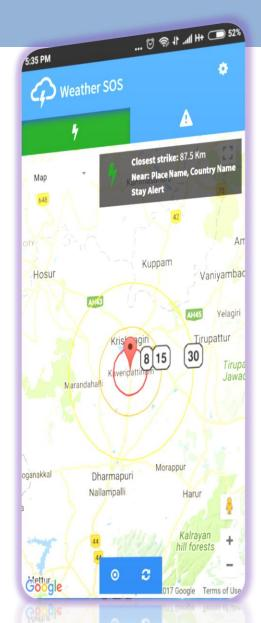
Mobile App Severe Weather Dissemination Product

≻Handy

- Can be downloaded in smart phone
- Local language
- GIS Plotted comprehensive data
- > Alerts
- > Advisory

<u>Severe Weather Alert App – Key Features</u>

- The home page of the app is a comprehensive map view of the real time occurrences of lightning(s) around the user's current geo location.
- The concentric circles at the center of the map view show the lightning occurrences that span from a radius within
 - 10 KM (RED high danger) ;
 - within 20 KM (ORANGE moderate danger) ;
 - within 30 KM (YELLOW still within overall dangerous zone) from the user's current geo location..
- If there are lightning occurrences happening within any of these radiating circles, the pertinent color (RED, ORANGE, YELLOW) will be used as a warning indicator and the lightning alert box/header at the top left corner of the app screen will be displayed in the appropriate color. Green signifies normal weather and red emphasizes that the lightning has struck within a 8 km radius.
- The map view will also display the names of the locations of all lightning occurrences.
- The users can view lightning details either in Map or in Satellite view. They can also enlarge or diminish it. Users could use the 'locate' feature to zoom into the exact location they currently are in.
- The other Tab of the app is dedicated to DTA (Dangerous Thunderstorm Alerts).Real time alerts will be captured here.



SOS SMS Module

<u>**Description**</u> – This module preemptively notifies Vollage Revenue Officers (VROs) responsible for habitation centers regarding occurrences of inclement weather conditions such as lightning and thunderstorm alerts. Notification method will be in the form of SMSs

Events that trigger SOS SMSs to VROs	Text (in the regional language of choice)
Lightning (If VRO lat and long is at a proximity of <distance 0="" 8="" km="" to=""> from lightning then SMS will be sent to VRO mobile number – Every 30mins until lightning strike stops)</distance>	Dear user, this is a high severity alert of a lightning strike that is occurring at <village habitation="" name,="">. Immediate action to safeguard yourself and all your near fellow citizens who are in the proximity of the lightning strike should be taken up by you.</village>
Lightning (If VRO lat and long is at a proximity of <distance 15="" 8="" km="" to=""> from lightning then SMS will be sent to VRO mobile number – Every 30mins until lightning strike stops)</distance>	Dear user, this is a high severity alert of a lightning strike that is occurring at <village habitation="" name,="">. Immediate action to safeguard yourself and all your near fellow citizens who are in the proximity of the lightning strike should be taken up by you.</village>
Lightning (If VRO lat and long is at a proximity of <distance 15="" 30="" km="" to=""> from lightning then SMS will be sent to VRO mobile number– Every 30mins until lightning strike stops)</distance>	Dear user, we are bringing to your notice a lightning strike that is occurring at <village habitation="" name,="">. Take all adequate measures to protect yourself and your fellow citizens, All warnings and guidance to avoid unfortunate loss of lives should be addressed promptly by you.</village>

SOS IVR Module

<u>**Description**</u> – This module preemptively notifies VROs responsible for habitation centers regarding occurrences of inclement weather conditions such as lightning and thunderstorm alerts. Notification method will be in the form of IVR alerts

Events that trigger SOS IVR alerts to VROs	Voice Alert (in the regional language of choice)
Lightning (If VRO lat and long is at a proximity of <distance 0="" 8="" km="" to=""> from lightning then SMS will be sent to VRO mobile number – Every 30mins until lightning strike stops)</distance>	Dear user, this is a high severity alert of a lightning strike that is occurring at <village habitation="" name,="">. Immediate action to safeguard yourself and all your near fellow citizens who are in the proximity of the lightning strike should be taken up by you.</village>
Lightning (If VRO lat and long is at a proximity of <distance 15="" 8="" km="" to=""> from lightning then SMS will be sent to VRO mobile number – Every 30mins until lightning strike stops)</distance>	Dear user, this is a high severity alert of a lightning strike that is occurring at <village habitation="" name,="">. Immediate action to safeguard yourself and all your near fellow citizens who are in the proximity of the lightning strike should be taken up by you.</village>
Lightning (If VRO lat and long is at a proximity of <distance 15="" 30="" km="" to=""> from lightning then SMS will be sent to VRO mobile number– Every 30mins until lightning strike stops)</distance>	Dear user, we are bringing to your notice a lightning strike that is occurring at <village habitation="" name,="">. Take all adequate measures to protect yourself and your fellow citizens, All warnings and guidance to avoid unfortunate loss of lives should be addressed promptly by you.</village>

Integrated Communication Platform

- Earth Network, through it's wide spread sensors, collects weather information and streams the information into a cloud server.
- The <u>Visualization</u> component of the Integrated Communication Platform will :
 - Visually depict the weather information across all habitation centres
 - Highlight impacted habitation centres during inclement weather conditions (lightning, dangerous thunderstorms). Impacted habitation centres are those that are in the vicinity of the lightning/DTA occurrence
 - Display corresponding information (Village Revenue Officers (VRO) details, contact coordinates ..etc) within the visualization component
- The **<u>Communication</u>** component of the Integrated Communication Platform will :
 - Provide the integrated facility for users to communicate with habitation centre VROs, either via phone or SMS or IVR, on-demand and as needed.
 - Allow selection of the recipient of the communication(s) and mode of communication from within the Visualization component
 - Allow capture of <u>multi-lingual</u> content/message that needs to be communicated to the selected VROs within the Visualization component
- The <u>Audit/Log</u> component of the Integrated Communication Platform will :
 - Maintain audit of all outbound and inbound audio and text communications
 - Allow replay of audio communications (inbound or outbound), which will greatly aid regulatory compliances
 - Allow users to better identify their areas of operational inefficiencies (Example : inbound call drops peaking at certain times, outbound content not accurate or of poor quality ...etc) and help improve on these areas promptly and efficiently.

Impact of Early Warning Systems in World

Country	Type of LDS Network	Annual Lightning strikes in billion	Annual death rate Approx
USA	 1.Ground based systems - 1.1. Bipolar Radars 1.2 Electric field detector 1.3. Low VHF LDS 2.Satellite based sensors 3.Mid air sensors 	1.4	59
Europe	 1.Ground based systems 1.1. Bipolar Radars 1.2 Electric field detector 1.3. Low VHF LDS 2.Satellite based sensors 	1.0	60
China	Same as Europe	1.45	450
India	1.Ground based systems1.1. Doppler Radars1.2 Low VHF LDS2.Satellite based sensors	1.2	2500
Sri Lanka	Ground based Low VHF LDS	0.9	300
Nepal	Ground based Low VHF LDS	0.6	600
Bangladesh	Ground based Low VHF LDS	0.7	1100
Singapore	1.Ground based systems 1.1.Electric field detector 1.2. Low VHF LDS	0.7	12

Jharkhand Project - Lightning Zone Mapping 2008-2012

Second Research project undertaken with the help of Birla Institute of Technology, Mesra and NASA, U.S.A Period 2008-2012 Lightning event count (LEC) was recorded \succ Least LEC - < 50 Highest LEC – 446 Lightning Voltage Least – 50 KW Average – 100-200 KW Highest – 2000 KW Village named Bajarmara with yearly loss of 15-20 lives Level I – 15 Districts, Level II- 09 Districts

A Pilot Project MONITORING LIGHTNING AND THUNDER ACTIVITIES IN JHARKHAND

Duration : 03 Years 2008-2010

Objective: To delineate the Jharkhand state in terms of frequency, intensity and severity of lightning incidences for prioritized adoption of safety measure

Lightning Detection Centres

- 1. RAC Campus.....Central monitoring unit
- 2. ZRS Chianki.....Field unit
- 3. ZRS DarisaiField Unit
- 4. KVK JagannathpurField unit
- 5. ZRS Dumka.....Field unit
- 6. Gauria Karma Farm.....Field Unit
- 7. Mobile lightning detection unit

Sensor: Boltek LD-250 (imported from Canada)....500 km Resol.

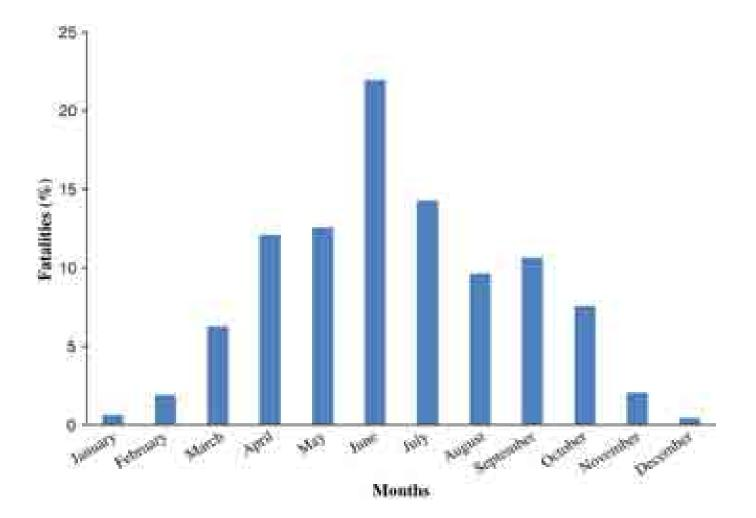
Data was Collected

Time Lat Long Distance No. of strike/min Severity class Progress

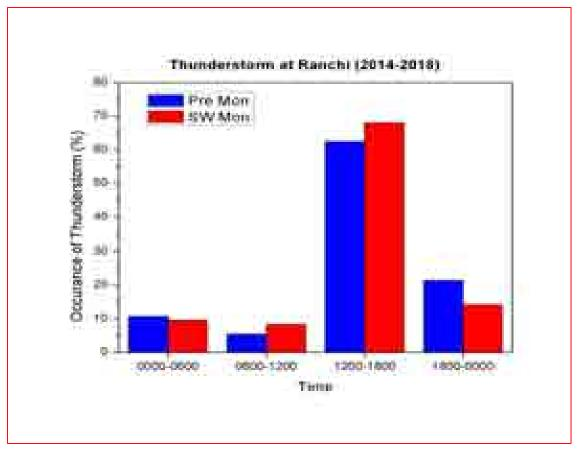




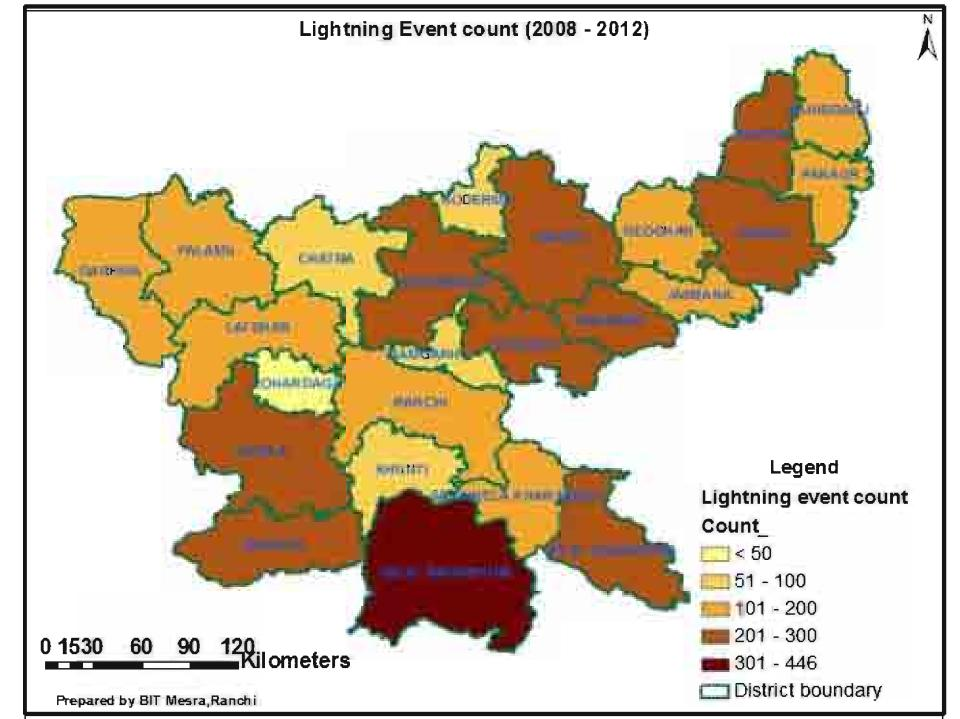
Lightning Fatalities Monthwise trend



Thunderstorm & lightning in Jharkhand



Probability of Initiation of TS is found 64% and 68% during 1200-1800 hrs IST in pre-Monsoon and Monsoon seasons respectively.



Lightning Profile : Jharkhand

Level	No of Districts	Name of Dsitricts
Level I	15	East Singhbhum, West Singhbhum,
		Saraikela Kharsawan, Ranchi, Ramgarh,
		Palamu, Chatra, Latehar, Koderma, Giridih,
		Hazaribagh, Lohardagga,Dumka, Deoghar,
		Khunti,
Level II	09	Simdega, Gumla, Garhwa,
		Bokaro, Dhanbad, Sahibganj, Godda, Pakur,
		Jamtara.

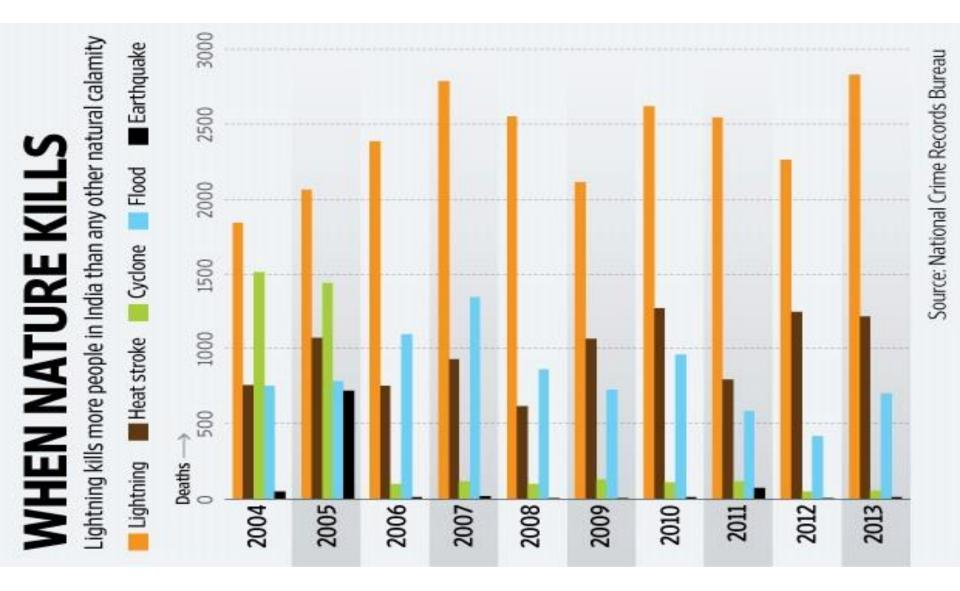
Lightning referred in CoP Paris 2015 by PM India as byproduct of extremities of Climate

India's problems shows how the poor are most exposed to changes in the environment. It also, however, demonstrates

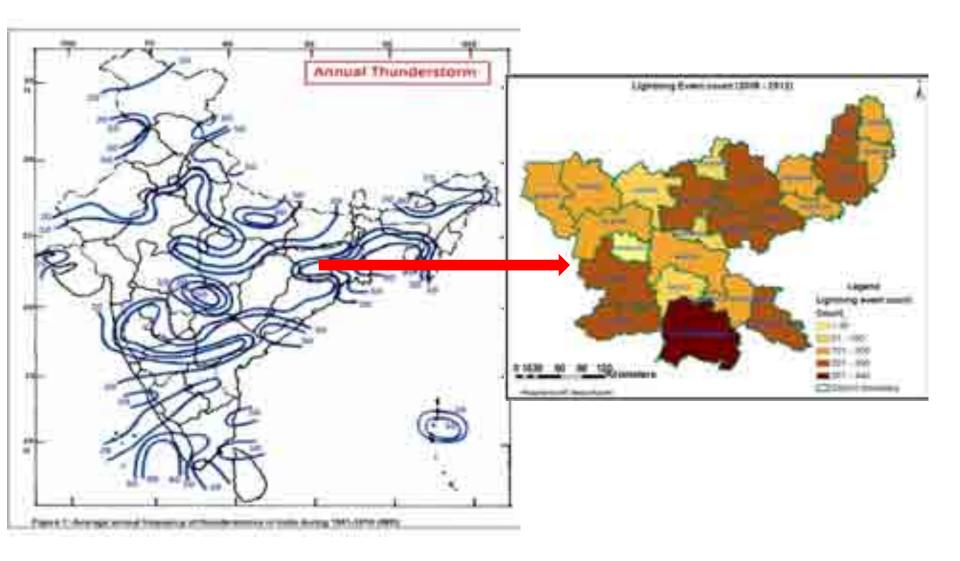


the desperate need for economic development. While reducing global warming may slow the increase in lightning deaths, the fastest way to help these farmers is to get them off the fields

Lightning Kills more people in India than any other natural calamity



Annual Thunderstorm



Lightning Resilient India Campaign

- 1967-2017 More than 1 lakhs deaths (NCRB)
- 80 % districts are effected
- Lightning frequency increased 5-8 times
 - > Coastal 12 times
 - > Hills 10 times
 - > Plains 8 times
- Lightning strike kill rates multiplied
- Lightning current strength increased 1.3 bn Volt
- Lightning counts 3 crores plus

Lightning Resilient India Campaign वज्रपात सुरक्षित भारत अभियान 2019-2021 Launched on 26 March 2019 at IIT Delhi

Lightning Resilient India Campaign

Aim

To reduce the deaths and losses to humane , livestock, flora and critical infrastructures due to lightning up to 80% within 03 years by collective efforts

Lightning Resilient India Campaign

Vision

To create a Lightning Resilient Society through a comprehensive, multipronged innovative approach and collective action thereby taking Multi Hazard Early Warning to the community up to last mile, capacity building and creating lightning safe infrastructures with focus on local disaster hotspots in accordance with the Sendai Framework for Disaster Risk Reduction(SF DRR) and zero tolerance towards avoidable disasters.

Mission

To bring down the deaths due to lightning by 80% in a period of three years from 2019 to 2021 through increased standardised instrumentation ,prompt dissemination of early warning to last mile through committed volunteers in user friendly manner, create a culture of safety through active capacity building through education, awareness & training and guidance on installation of lightning safety devices in critical infrastructures like school, hospital. community centers etc.







Lightning Resilient India Campaign वज्रपात सुरक्षित भारत अभियान



When lightning roars Never stand under tree or outdoor जब बिजली करें गर्जना पोड के नीचे कभी ना रहना

Lightning Resilient India Campaign Focus

- Disaster Hotspots identification, enlisting, capacity building and operationalisation, priority being rural areas.
- Instrumentation .Increased , cost effective standardized instrumentation .
- Lightning Early Warning to reach to community to last mile in user friendly manner in local language with actionable inputs
- Capacity Building Create a culture of safety through extensive drive on education, awareness and training drive with impact and assessments. Create Master trainers at State , district and local level at various tiers like school, rural (panchayat), health , industries .

Lightning Resilient India Campaign Focus

- Automatic Weather Station (AWS) promotion for point validation of weather information and awareness towards climate change
- Lightning Protection Devices Promotion of correct Lightning arresters /conductors amongst Individual to Institutional level. Schools & Hospitals must have lightning Arresters.
- Research and Development on climate change adaptation, creation of data base and analysis of local disaster hotspots

Lightning Resilient India Campaign Objective

Competent Technical body at National level and state level to advise states on scientific approach to Lightning – spatio temporal vulnerability mapping, standardised instrumentation , Multi Hazard Early warning Systems , Emergency communication systems and Lightning Protection Device.

> Weather Data Processing and Dissemination Protocol

Promotion of Weather Observing Systems especially Automatic Weather Stations down to Community level, through Government and Non Government Organizations in Agriculture, Industries, education etc.

Lightning Resilient India Campaign Objective

Enhance Weather and Climate Resilience Activities-Enhance /mainstream Local level platform to be created amongst community with special focus on immediate, short and long term activities.

Create Hazard safe hutments in sensitive zones on priority.

- Create a reliable data base
- Policy Advocacy.
- Research and Development.
- Knowledge sharing

Lightning Resilient India Campaign Strategy

- National level web platform educative & interactive www.lightningcouncil.com
- Networking of stakeholders at National, state district and community level volunteers
- Local Disaster Hotspots enlisting
- Address highly vulnerable local disaster hotspots on priority
- Network of volunteers
- Technical support up to last mile

Lightning Resilient India Campaign Strategy

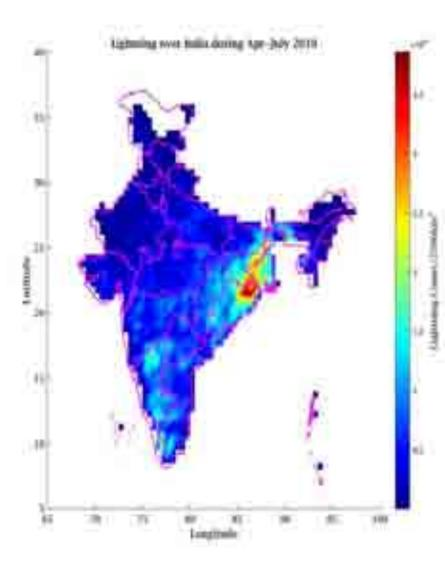
- Multi tier network
 - Academia Universities , IMS, AAM
 - School
 - Farmer Rural development,
 - Hospitals
 - SHGs
- Feedback system First Review report to NDMA and IMD by end of May 2019
- Evaluation and monitoring
- Documentation


Lightning Resilient India Campaign

Ser	Level	Government Agency	Academia	Others
1	National	IMD (Ministry of Earth Science) National Disaster Management Authority (NDMA)	IIT Delhi Institution of Engineers	IMS IEEE , Media PSU & SPONSORs
2	State	Regional IMD Office State Disaster Management Authority(SDMA)	Regional University	IMS State Chapter IEEE , Media PSU & SPONSORs
3	District	District Met Office District Disaster Management Authority (DDMA)	Local College	IMS Local chapter IEEE , Media PSU & SPONSOR
4	Block / community	Block Revenue/ Disaster Management Local community based organization	Local bodies	IMS Local chapter IEEE , Media PSU & SPONSOR

Lightning Resilient India Campaign

joint initiative by India Meteorological Department and Climate Resilient Observing Systems Promotion Council





the second se

Mid Monsoon 2019


Lightning Report



Figures 2 : Baltining stilles smalls comming - Jhut 22 states

Odishe have with # table rightning enrites which is 15% of total strikes. Mathanashina, Karmataka, West Bengal, Madinya Pradesh, Iharkhand, Uttar Pradesh and Andhra Pradush together account for more than 50% tightning strikes of India. Details about other states and at appendix. States can out for micro-constitut of above strikes upto taluka /ponchayat Level from CROPC at cropshift amell.com

Lightning Flach Counts HC vs CG



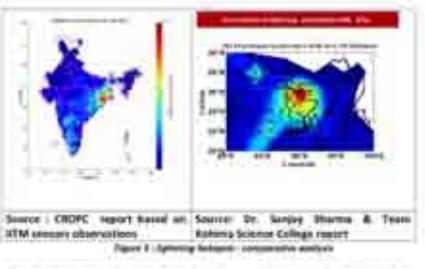
Lightning Day 01 April 2019 to 31 July 2019

Agent 4.) Ighting devi doing April Max. Aver and July (Societ 1 MD 8 10M)

The number of lightning days across india has shown significant momane, every reserve progressively. July witnessed highest lightning days, especially is the later half due to tactulent arout of monsoon. There has been constant lightning almost every day in new or the other parts of country. Odishs and Analtra Prodesh have so far been most lightning active states, taleaily, incation specific mapping of lightning days would figure out the trend for which states can approach CROPC separately with their specific respondements.

East to North East – the lightning road

Eight states of North East comprising of Assam, Arunachal Pradesh, Meghalaya, Manipur, Mizoram, Nagaland, Tripura and Sikkim –the 2.4% of geographical area of India with 3.86% of national population falls in the most hot lightning rod zone. Our research reveals that it orginates from Chotanogpur Plateau – the confluence of Odisha, West Bengal and Iharkhand ; extend through Bangladesh to Patkai plateau of Meghalaya affecting other North eastern states. This corroborates the study done by Prof. Sanjay Sharma and his team of Kohima Science College, Kohima presented at NESAC, Shillong on 22 June 2019 during Lightning Resilient india Campaign in North East.



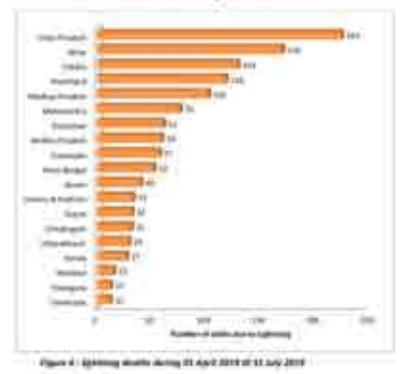
Strate Intern Disease (International International

Management (College Based)

Lightning Deaths

Street States in Anny States

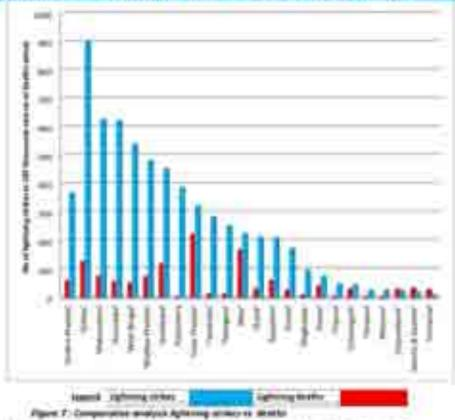
This report on lightning deaths has been complex based on reports, as received from state Governments or media or reported by Volunteen. With few states, the state is still being recording .



Utter Pradeck tops the list followed by Biher, disrichand, Madhya Pradeck, Odska, Makanashtra are other high fatafilms states, Each state of the searchy has incurred insees due to lightness. There are more than double the number of injured too.

and the second second

Comparative analysis Number of Lightning strikes vs Lightning deaths



(minito werk # 1446 pine contact the region), strates and records interactly of 1355 is werth producing in other scanes. This shall be self-required by and specific solutions recard attents in fractionary for starting to approximate particulation in Approximate forward that Company's and producing lightness (in comparison) with comparison or a

the state is the state of the s

Marcon Marcon Street

Recap Lightning Case Studies 2019



What happened in Guirar, flaiaithan, Madhya Pradesh, Maharashtira in Western and Central India on 16 April 2019, a new central

Test of a second s



03-04 may 2019 Cyclone Fani IUL Ostok with task of strikes had zero lightning casualty whereas UP toot 10 people

THE OWNER.

And Address of the second seco





Central and East India Fre moreaon while spread lightning strikes create maybern on 28 June 2019



Mont Intel week Delever memocorr had a turburnet start with wells option Sphirsby frees 25-11 July (2018 causing here that 200 desting



(Strengt Association and Strengt Agence). It is not the

this comment (1910 reprinting the section

Mid Monsoon 2019

Lightning Report

Lightning Deaths of Animals

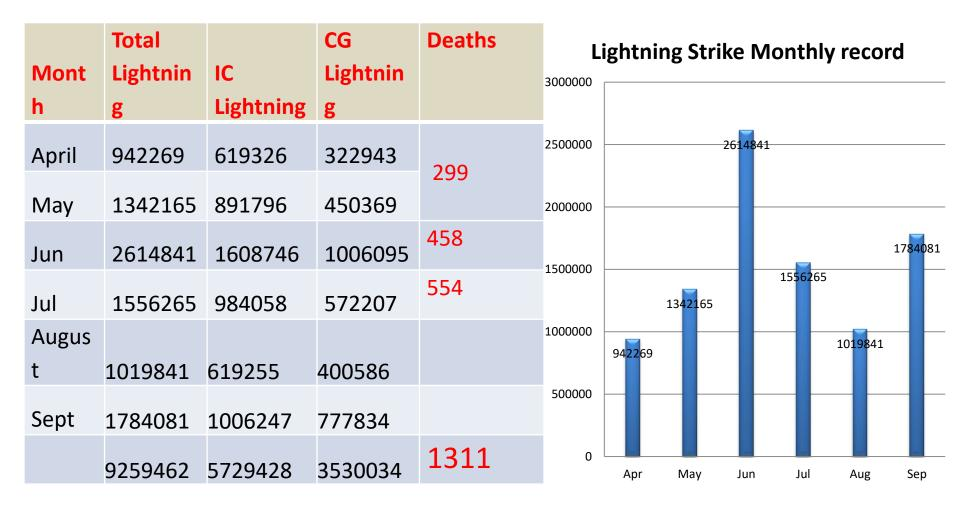
There have been phenomenal losses of animals like large number of cows in Ultar Prodesh. 250 sheep in Koshinin, 200 goats in Ultarakband. One elephant alled due to Lightning sinile and so many losses not even reported part Terri' Odshe, Biller, Markhand and hills.



Government of India (Ministry of Animal Husbandry) has an Animal Disaster Management Plan. But for its compliance at state level both MoAH and Ministry of Home Affairs and NDMA need to take cognizance and issue necessary guidelines to states.

United Antibus General Systems American Careed

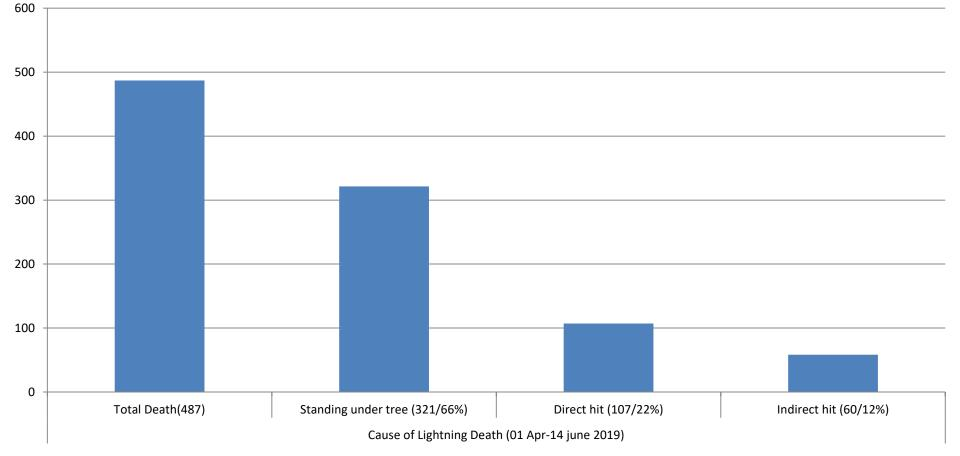
Mid Monsoon 2019 Lightning Report - Summary



Mid Monsoon 201 Lightning Report Lightning deaths Category wise

🗖 ग्रामीण किसान 🗖 शहरी महिला 🛛 बच्चों 96% Urban 4 % Farmer 65 % Women 34% Rural 96% Children 35%

Lightning Deaths : Primary Cause



LIGHTNING **DEATHS ARE** AVOIDABLE

Natural art Early Warning

Warning Signs

If you feel your hair stand on end, skin tingle, or hear crackling noises (signs of an imminent lightning strike) assume a "lightning-safe position."

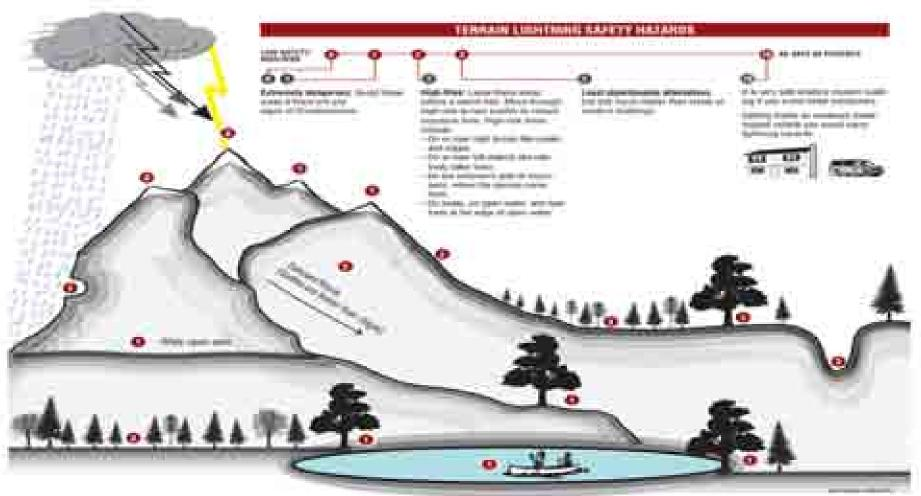


If you can see it (lightning), flee it; If you can hear it (thunder), clear it.

Backcountry Lightning Risk Management

****************** **BACKCOUNTRY LIGHTNING RISK MANAGEM**

No place subboors is safe from lightning. Lightning is an objective housed. Your behavior can reduce the risk of that hazard harming you



Backcountry Management of Lightning Risk

BACKCOUNTRY LIGHTNING RISK MANAGEMENT No place outdoors is safe from lightning. Lightning is an objective hazard. Your behavior can reduce the risk of that hazard harming you TERRAIN LIGHTNING SAFETY HAZARDS LOW SAFETY 0 AS SAFE AS POSSIBLE 00 n 0 5 It is very safe inside a modern build-Extremely dengerous: Avoid these High-Risk: Leave these areas before a storm hits. Move through Least obje ctionable alternative reas if there are any but still much riskier than inside of ing if you avoid metal conductors high-risk terrain quickly to reduce exposure time. High-risk areas Getting inside an enclosed metal topped vehicle can avoid many -On or near high terrain like peaks ightning hazard and ridges - On or near tail objects like rela-lively tailer trees - On the windward side of moun-tains, where the storms come from On boats, on open water, and near trees at the edge of open water 4.4.0 4 4 4 Wide open area 4.444 0,11

REDUCING LIGHTNING RISK IN THE BACKCOUNTRY

Backcountry settings are at least a 30-minute wak from the nearest vehicles or modern buildings, where you can easily find hade aheter. There are four actors that can reduce your lighting risk in the backcountry, but none of them can make you as safe as gatting in a modern building or a mati-topped vehicle. These behaviors are listed in order, and each is roughly twice as important as the next.

1. TIME YOUR VISITS TO HIGH-RISK AREAS WITH LOCAL WEATHER PATTERNS.

Timing activities with sale vecitier requires involvedge of both typical and rocent local weather patterns. There is no such thing as a *surprise or freak* storm. You must set turnaround lines that will get you off of exposed terrain before atorms arrive. You need to observe the changing weather and discuss its status with your group. If you have logistical delays, you may need to change you plan rather than on a thunderstorm. Begin your turnaround if you hear thur, the evident starts and the sets than 10 miles awey).

2. FIND SAFER TERRAIN IF YOU HEAR THUNDER.

Safer terrain in the backcountry can decrease your chances of being atruck. Uptihning tends to hit high points and the surrounding terrain. Avoid peaks, ridges, and significantly higher ground during an electrical atorm. If you have a choice, descend a mountain on the side that has no clouds over it, since strikes tend to be less frequent on that side unfil the clouds more over it. Once you get down to low, rolling terrain, atrikes are so random you shouldn't worry about terrain as much. Move to safer terrain as soon as you hear thunder, not when the atorm is upon you.

Select tent sites that may reduce your chances of, being struck or affected by ground current. If you are in a tent in "safer terrain" and you hear thunder, you at least need to be in the lightning position. Lying flat increases the risk of lightry by ground current. If your tent is in a more dangerous location, such as on a ridge, in a broad open area, or near a tail tree, you must exit the tent and get to safer terrain before the storm arrives, and stay there until it has passed.

In gently rolling hills, lower flat areas are not safer than the higher flat areas because none of the gentle terrain attracts leaders. Strikes are random in this terrain. Look for a dry ravine or other significant depression to reduce risk.

The flash-bang ranging system measures how far avery a flunderstorm is, but sometimes it is imposisible to tell which flash is associated with which bang. The flash of light travels far and enough that it is virtually instantaneous. The sound travels a mile avery five seconds (Hern's ace) so clearly you just court the number of seconds between the obvious flash and the obvious bang, and divide by five to determine how many miles away the storm is. Divide the time by three to see how many kilometers distant the atorm is, Do not stake your (He on the reliability of this randing event-

3. AVOID TREES AND LONG CONDUCTORS ONCE LIGHTNING GETS CLOSE.

Wide open ground offers high exposure to lightning. Avoid trees and busines that rise above others, since, the highest objects tend to generate upward lieaders. Your best bei is to look for an obvious ravine or diopression before the storm this, then spread outyour group at 20 loot (7m) intervals to reduce the risk of multiple injuries. Assume the tightning position.

Caverer (Fig. 3) should avoid cave entrances during thundrationms. Small overhangs can allow areas to cross the gap. Natural caves that go far into the ground can be struck, either via the entrance or through the ground. People have been shocked standing in water hait a mile inside caves. If you are caving near an entrance during electrical activity, don't stand his water, avoid metal conductors like ladders, cables, and railings, and avoid bridging the gap between celling and thoo:



Safest

Boaters need to start getting off the water long before a storm arrives. Avoid tall trees near the edge of the water.

4. GET IN THE LIGHTNING POSITION IF LIGHTNING IS STRIKING NEARBY AND YOU CAN'T GET TO SAFER TERRAIN.

The lightning position (Fig. 4) is for waiting out storms in stationary situations when it is impractical to move to a safer location. It is important to reduce your overall footprint on the ground (Fig.1).



Lightning Safe areas

Cloud base

Away from trees

Seek lowest ground or hollow Away from crags & ridges

Put on waterproofs and sit on mat with knees drawn up to body



Positive charges
 Negative charges



Capacity Building Drive



- States need to build capacity of community by carrying out comprehensive training program at District, Block and village level, especially far flung rural population
- Regular and extensive training of rural masses involving PRIs,ULBs, NGOs School teachers and students, Aanganwadi ,health and water & sanitation workers , Govt. Institutions ,

Capacity Building Drive in University / Colleges and Schools



- States need to collaborate with academia / University
- > University to adopt schools
- Lightning and thunderstorm be included in school curricullum
- Local School children be imparted extensive education, training and awareness
- Aanganwadi , primary schools be the focus
- School children be ambassdor to rural areas





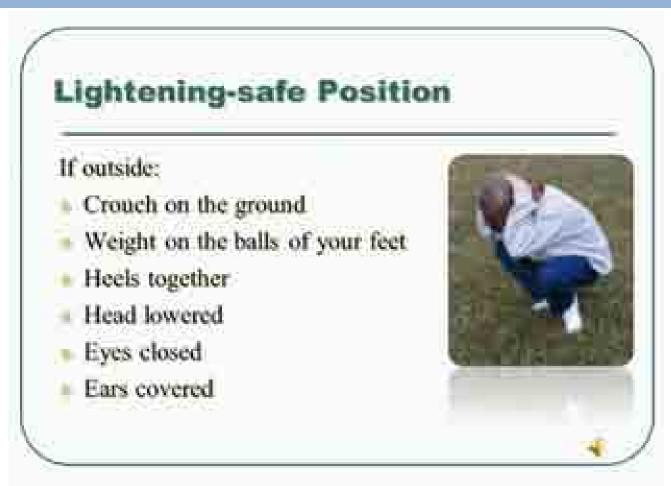




Lightning Resilient India Campaign



Lightning Safe Position



CAUTION : If you are in a group, don't crouch together, disperse and maintain distance from each other

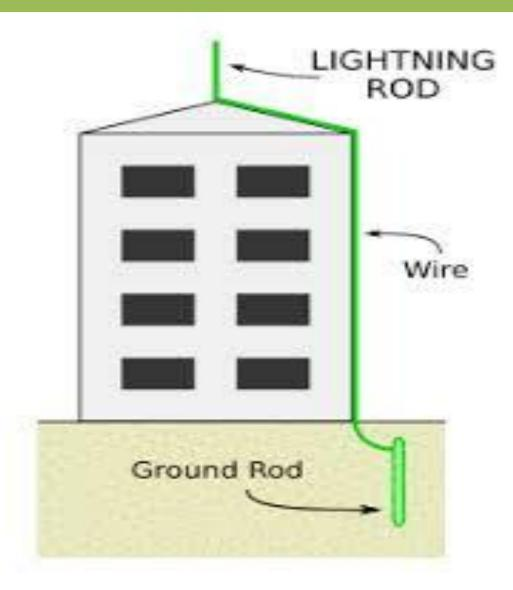
Lightning Protection Device

Lightning Conductor – passive device

- Lightning Arrestor Active device
- ➢ NBC 2016 − IEC 63202

BIS – revising electrical parameters for wiring and appliances

Lightning Protection Device



Lightning Protection Device : Highest Point



Lightning Protection to Solar Panels





Lightning Safe Grid

- Lightning arresters are devices which arrest the lightning before it is formed and hence there is no sound and light.
- Based on expected intensity of lightning , Lightning arresters are installed in series to make the lightning safe
- However, Lightning is recorded by an electronic counter.
- Babadham and Nandan Pahar Deoghar, JSCA Stadium Ranchi, Birsa Munda Airpor are safe grids







Cyclone Shelters

 879 Safe Cyclone Shelters made out of World Bank fund & GoJ

> Safety

- Flood upto 5 meters
- Wind speed 200 kmph
- Lightning 200 K A
- Heavy rain
- Early warningDissemination System EWDS

୍ର୍ଭ <mark>ବାତ୍ୟା 'ଫୋନି' ପାଇଁ ସତର୍କତା</mark> ଯଥାଶୀଘ୍ର ଜିକଟସ୍ଥ ବାତ୍ୟା ଆଶ୍ରୟସ୍ଥଳୀକୁ ଚାଲିଯାଆନ୍ତୁ । ନିଜ ଜିନିଷ ଅପେକ୍ଷା ପ୍ରଥମେ ନିଜକୁ ସୂରକ୍ଷିତ ରଖନ୍ତୁ ।



How odisha ensured zero Lightning deaths https://www.preventionweb.net/news/view/65197.



How Odisha ensured Fani caused no lightning-related deaths

Lightning arresters mounted over cyclone shelters helped save lives

VINSON KURIAN

The Odisha Government has come in for all-round praise for its state of preparedness that helped minimise loss of life and property during Cyclone Fani."

The early warning inputs by the Indian Meteorological Department (IMD) were promptly utilised to execute the mammoth task of evacuation of more than 11 lakh people to 879 cyclone-safe shelters. This was a major achievement.

This went to prove how

the State has come a long way since its calamitous tryst with the Super Cyclone of 1999 that claimed nearly 10,000 lives, besides causing extensive damage to means of livelihood and property.

New benchmark

The State has also set a benchmark for itself and other vulnerable States by achieving 'zero death' from lightning associated with the cyclone.

Lightning surge is integral part of any cyclone and a large number of deaths are 'rani' sparked more than lakh lightning strikes in Odisha but did not kill because of the lightning arresters

always attributed to it. Based on past experience, cyclone shelters along the coastline are most vulnerable.

'Fani' sparked more than lakh lightning strikes in Odisha but did not kill thanks to lightning arresters mounted over the cyclone shelters. But, a weakened 'Fani' claimed 10 lives from lightning, four in Chandauli Uttar Pradesh and six in Bangladesh. Odisha is an exception here, notes Col Sanjay Srivastava, Convener of the New Delhi-based Lightning-Resilient India Campaign. Srivastava is also Chairperson of the Climate-Resilient Observing Systems Promotion Council.

Installation of lightning arresters at the cyclone shelters constructed under the World Bank-funded National Cyclone Risk Mitigation Project was a major challenge. Srivastava told BusinessLine.

Odisha is one of the most lightning-prote State baving incurred 1,256 deaths during the last three years from 2015-2016 to 2017-2018.

After cyclone Fani , the State Disaster Management

Authority reviewed the status of lightning arresters. Out of the 879 installed, only one was found damaged, which was repaired immediately. This sort of sensitivity alone yields results, Srivastava said.

Major killer

Lightning has become the biggest killer in India claiming almost more than 2,500 lives per year and as per inputs available, the country has meagre lightning-safe infrastructure.

In addition to loss of human life, there are huge unreported losses of livestock and wild animals and damage to electrical equipment

running into crore of ru-

Building Code

The National Building Cod 2016 has laid down detailen norms for installation of lightning and protection devices and each building a supposed to be cattered in lightning protection again vertical and lateral strikes.

The Lightning Resilient I dia Campaign Launch jointly by the Climate Res ent Observing Systems F motion Council, IMD, Delhi and World Vision In stresses on the need for stallation of protection tem in vulnetable buildi assets.

Adherence to IBC timeline







Lightning Resilient India Campaign वज्रपात सुरक्षित भारत अभियान



When lightning roars Never stand under tree or outdoor जब बिजली करें गर्जना पोड के नीचे कभी ना रहना







Lightning Resilient India Campaign वज्रपात सुरक्षित भारत अभियान

WHEN THUNDER ROARS, GO INDOORS!

- No place outside is safe from lightning during a thunderstorm
- Lightning can strike nearly 10 miles away from a storm
- If you hear thunder, lightning is close enough to strike you
- Move inside a strong building or an enclosed hardtop vehicle
- Avoid contacting inside wiring and plumbing during a thunderstorm; this includes appliances and corded phones
- Stay in shelter for 30 minutes after the last thunder
- If someone is struck by lightning, call for help immediately

Photo Cretti Margie Wiye

WHEN THUNDER ROARS जब बिजली करें गर्जना GO INDOORS तब पकके छत के नीचे ही रहना

Lightning Fatalities For Outdoor Sports

M

0....

choo




00

100



www.lightningsafeindia.com www.cropc.in



Leave the field

immediately

atë

Hint <u>30 minutes</u> after hearing thunder in return autside









Lightning Resilient India Campaign वज्रपात सुरक्षित भारत अभियान









Lightning Resilient India Campaign वज्रपात सुरक्षित भारत अभियान



ENSURE PROPER LIGHTNING ARRESTER AT HOME, SCHOOL, HOSPITALS, COMMUNITY CENTERS

Advantage of Mapping Lightning

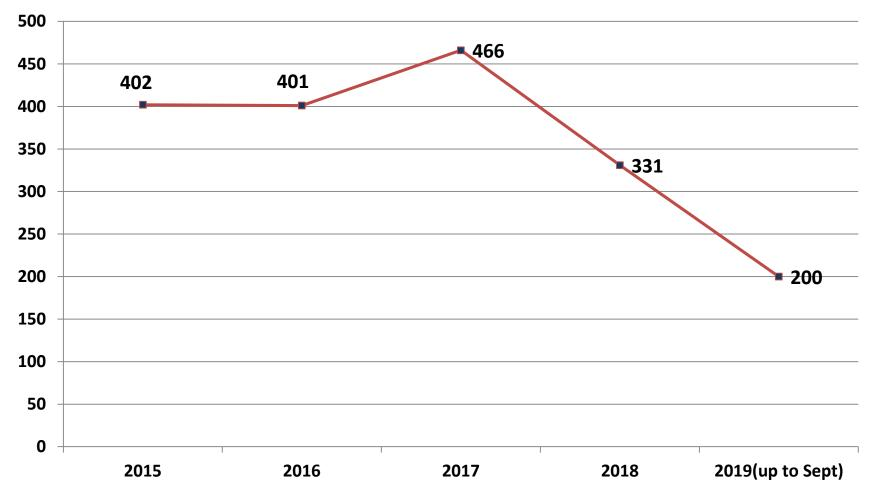
- Severe weather detection and warning Cyclone , hurricane , tornado, cloudburst
- Convective rain fall estimation
- Storm tracking
- Predicting aviation hazard
- Warning to Power Companies, Refineries, Fuel and Explosive Depot, Chemical Industries, Golf courses, outdoor sports, Beaches etc.
- Forest Fire forecasting
- Wild Life Protection
- Study of Nox generation
- Study of electrical sensitivity
- Magnetospheric- ionospheric research
- Solar Atmospheric studies

Prevention and Mitigation

- Elaborate guidelines issued to Government and non government organisations
- Jharkhand Building Bye Laws 2016 makes it mandatory for all G+2 and above building to install lightning conductors /arresters
- Schools , Industry , Government buildings to install lightning conductors / arresters
- Included in the school and college curricullum
- Part of Life saving skills programme
- Review and monitoring

ODISHA : IMPACTS

HUMAN CASUALTY



Enhance Preparedness

Check serviceability of Lightning conductors

Impact assessment and corrective measures

Awareness campaign

Research and Development

Monitoring and evaluation

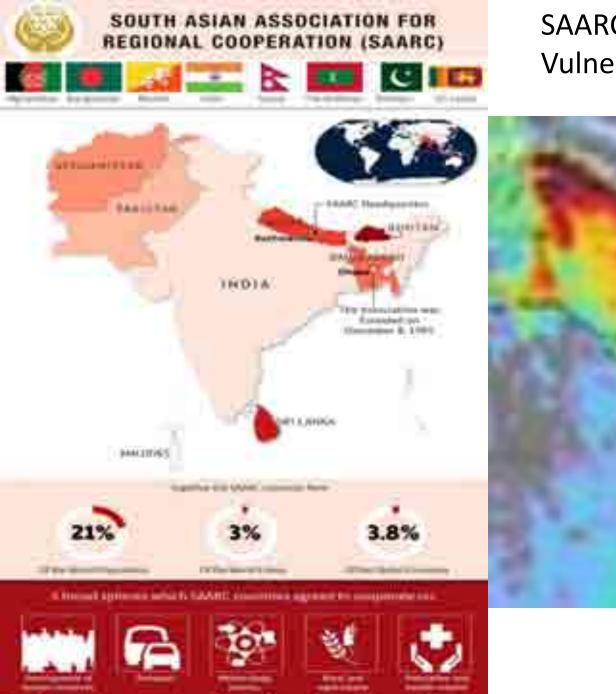
Lightning Early Warning Framework for SAARC Countries



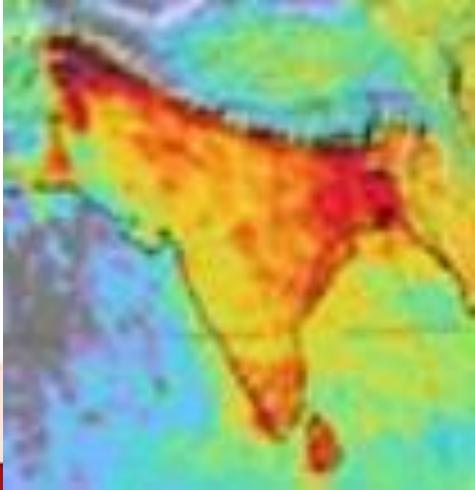
- HRVC Mapping of Lightning
- **Zone mapping of Lightning** prone areas
- Early Warning systems
 - * Early Detection of Lightning /storms
 - * Alert / warning system
- Enhance preparedness
 - **Prevention and Mitigation Bye laws**
- Capacity Building
 - * Training
 - *Awareness
- Lightning Protection- Creation of safe grid
- Monitoring, evaluation and Review.

Lightning Early Warning System

- World Meteorological Organisation (WMO) Conference June 2019 – decided India to undertake Regional services
- Severe Weather Forecast Demonstration Project on onsame to be converted into service
- Products needs Orientation and interpretation as per local needs
- SDMC can think of leveraging the same Climate Resilient Observing Systems Promotion Council (CROPC) can render necessary service.

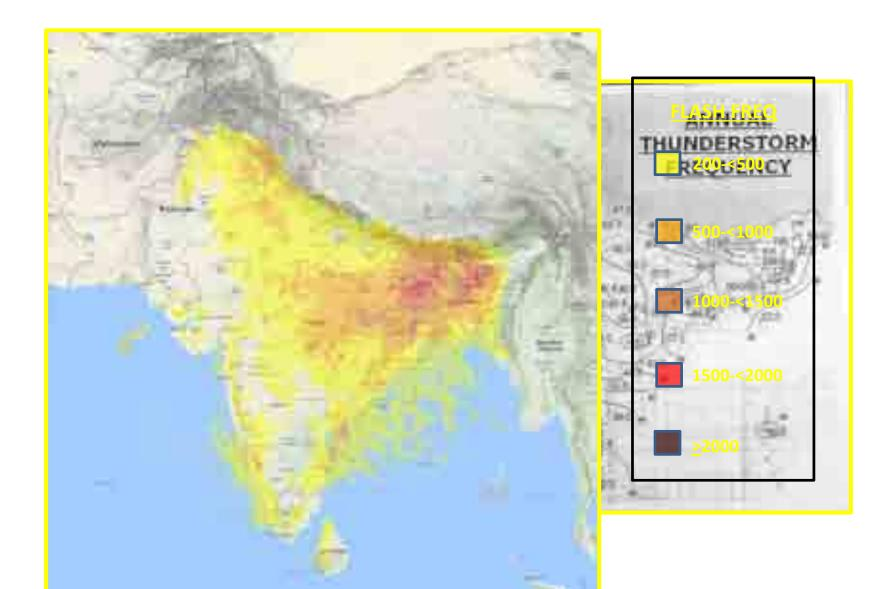


SAARC Countries Lightning Vulnerability Map



CUMULATIVE (FOUR YEAR) AVERAGE

(2013 - 2016)



Lightning Early Warning Framework for SAARC Countries









Lightning Resilient India Campaign वज्रपात सुरक्षित भारत अभियान



When lightning roars Never stand under tree or outdoor जब बिजली करें गर्जना पोड के नीचे कभी ना रहना

Wish you Lightning safe society Thank You

Lightning Resilient India Campaign Major Challenges

- Early Warning dissemination to last miles
- Common Alert Protocols (CAP) and flow of action
- Capacity Building-
 - * Education
 - * Training
 - * Awareness
- Lightning Protection System
- Non scientific based Actions
- Awareness towards Automatic Weather Station / spatial variability

Mid Monsoon 2019 Lightning Report

- Scientific Approach
- Identify Lightning Hotspot
- Early Warning
- Operationalise EW
- Dissemination to target group
- Awareness and education
- Lightning Protection
- Review and monitoring

Mid Monsoon 2019 Lightning Report

Road Map Ahead

- Lightning Hot spot Lightning Risk Atlas
- National Lightning Research Programme
- Lightning EW Max outreach
- Promotion to Lightning Protection
- Capacity Building training & awareness
- Medical treatment
- Long term initiatives
- Lightning Safety audit
- Lightning Resilience Index
- Lightning Sensors deployment coordination